

ENERGY DATA CONDUIT ENVERUS RS ENERGY

GENERAL

The Conduit for Enverus RS Energy (RS) maintains a local copy of RS's completion, production, and well data. We provide the data designed specifically for Esri's ArcMap, Tibco's Spotfire, and Microsoft's Excel complete with ready-to-run templates built using SQL Server native spatial geometries.

CONDUIT SYSTEMS OF ACCESS DESIGNED FOR ENVERUS

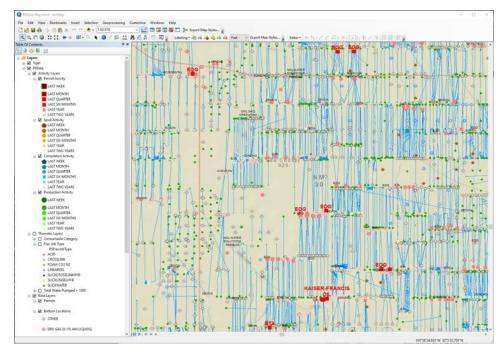
All referenced templates are in the 'RSData' folder located inside the master Conduit file folder. Please check with your administrator for the specific Conduit folder location.

ARCMAP / ARCGIS PRO

The Conduit for Enverus RS Energy data comes complete with a ready-to-run Esri ArcMap template for all your entitled data. These datasets are maintained in SQL Server Spatial tables and are performance-tuned and tested for ArcMap, ArcGIS Pro, ArcGIS Server, and Portal. The template includes recent activity layers for always updated activity mapping.

RSDATA MAP.MXD

The ArcMap template includes a print layout in the document for ANSI E $(34" \times 44")$ size.







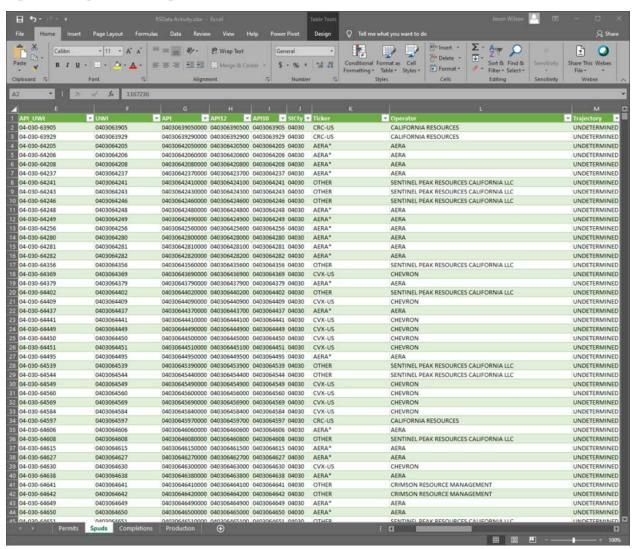
RSDATA MAP.APRX

The ArcGIS Pro template loads the same data as the ArcMap template pre-connected to the Enverus database.

ENVERUS RS ENERGY DATA FOR EXCEL

The Conduit for Enverus RS Energy data comes complete with an auto-updated Microsoft Excel template for recent Permit, Spud, Completion, and Production activity. These are updated daily in SQL Server and refresh automatically upon launching the template.

RSDATA ACTIVITY.XLSX





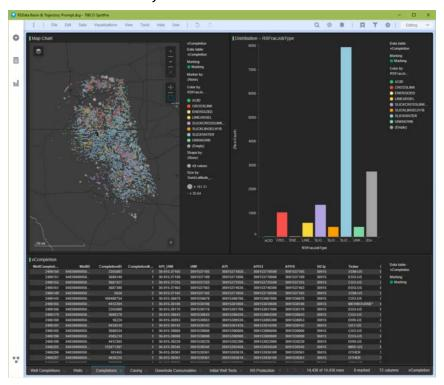


ENVERUS RS ENERGY DATA FOR SPOTFIRE

We provide a Tibco Spotfire template that loads data prompted on Basin & Trajectory, Operator, and State & County. This template loads and refreshes the data in Spotfire upon launching the template pulling new data directly from the Conduit updated SQL Server database.

RSDATA ACTIVITY.DXP

The activity template loads, refreshes, and relates 4 activity SQL views into spotfire upon opening the project. Note, the source data for this template comes from the Activity views instead of the Analytics views.



RSDATA BASIN & TRAJECTORY PROMPT.DXP

This template prompts you to choose 1 basin and 1 trajectory and includes monthly production.

RSDATA OPERATOR PROMPT.DXP

This template prompts you to choose up to 10 operators and monthly production.

RSDATA STATE & COUNTY PROMPT.DXP

This template prompts you to choose up to 3 states and 10 counties and includes monthly production.

SUPPORT EMAIL:

support@conduitresources.com

